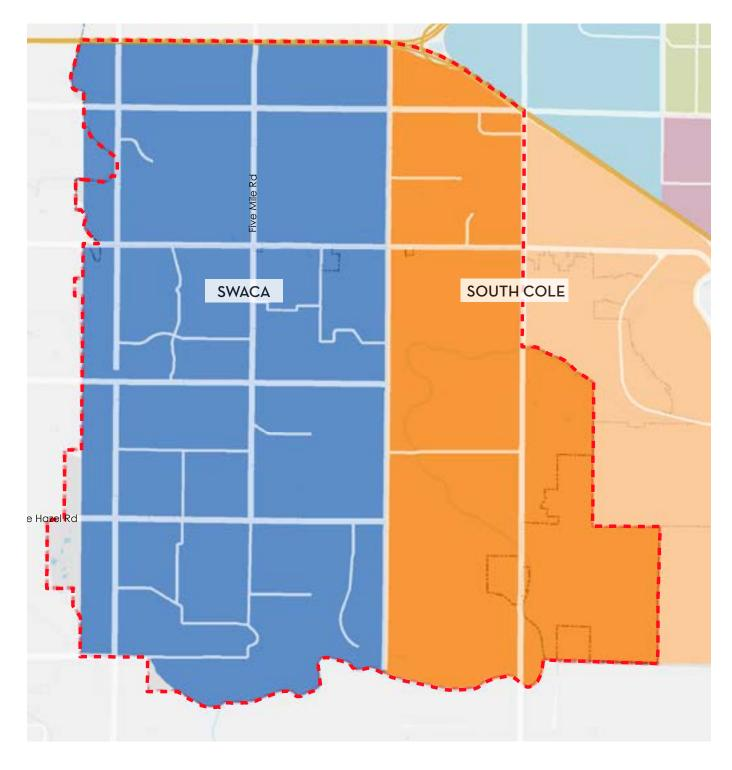
# Southwest Planning Area NEIGHBORHOOD ASSOCIATIONS







GET IN TOUCH

SOUTH COLE NEIGHBORHOOD ASSOCIATION southcolena@gmail.com



SOUTHWEST ADA COUNTY ALLIANCE (SWACA) NEIGHBORHOOD ASSOCIATION swadacounty@gmail.com

# South Cole **NEIGHBORHOOD ASSOCIATION**

### **NEIGHBORHOOD NUMBERS**

2	NEIGHBC POPUL 12,0	ATION PO	DF CITYWIDE DPULATION 5.1%
		SOUTH COLE	CITYWIDE
Å.	% POP CHANGE (2010-2019)	14%	13%
<b>T f</b>	MEDIAN AGE	36.1	37.2
	AVERAGE HOUSEHOLD SIZE	2.73	2.35
	MEDIAN HOUSEHOLD INCOME	\$63,825	\$55,029
	HIGH SCHOOL OR HIGHER	92%	94.9%
	BACHELOR'S DEGREE OR HIGHER	29%	43.2%
	% MINORITY	18%	17.6%

	POPUL H COLE	10ITA.		GE GR	
<u>YEARS</u> 80 +					
70 -79					
60-69					
50-59					
40-49					
30-39					-
20-29					-
10-19					
O-9					
C	0%	5%	10%	15%	20

NEIGHBORHOOD % OF CITYWIDE HOUSING UNITS HOUSING UNITS 4.3% 95

### % OF HOUSING UNITS BY HOUSING TYPE\*



### COMMUNITY ASSETS



### **TRANSIT ROUTES** 누루

### R28 Cole/Victory

### COMMUNITY SPACES

- PARKS: South Boise Loop Trail **L** 
  - SCHOOLS: Frank Church High, Maple Grove Elementary, Silver Sage Elementary, Stevens-Henager College, West Junior High

## **ENERGIZE OUR NEIGHBORHOODS INVESTMENT & PLANNING**

Fiscal Years (FY)	# Projects	Total \$
1994-2004	0	\$-
2005-2015	0	\$-
2016-2020	0	\$-
Total	0	\$-

OWNER OCCUPIED 81% 56.1% HOUSING UNITS RENTER OCCUPIED 15% 36.2% HOUSING UNITS VACANT HOUSING 4% 8% UNITS MEDIAN HOME \$233,416 \$222,462 VALUE

AVERAGE AUTOS PER HOUSEHOLD	2.1	1.8
HOUSEHOLDS WITH 0 VEHICLES*	4%	6%
DRIVE ALONE COMMUTE TRIPS*	83%	79.7%

Sources: 2018 Esri Demographic & Market Estimates; 2019 VRT Routes; 2018 ACHD Bike Facilities, 2018 Ada County Tax Assessors Office, \*\*\*2013 Tree Canopy & Impervious Surface, \*2012-2016 American Community Survey

NEIGHBORHOO	South Col
D ASSOCIATION	Φ

Ŷ	SOUTH COLE	CITY
SQUARE MILES	10.6	85
TREE CANOPY***	5%	14%
IMPERVIOUS SURFACE***	18%	6%
SIDEWALK COVERAGE	60%	69.8%
MILES MISSING SIDEWALK	51.1	508.6
% OF LAND VACANT	28%	21%
BUSINESSES	726	10,378
CREATIVE VITALITY INDEX (CVI)⁺	0.79	1.42
CVI measures th	ne concentro	ution of the

<sup>+</sup>CVI measures the concentration of the arts sector for zip code 83709 & city.



### **BIKE FACILITIES**

- BIKE LANES: Amity Rd, Cole Rd, Desert Ave, Hackamore Dr, Orchard St, Saturn Way, Umatilla Ave, Victory Rd, Vinnell Way, Wright St
- DIFFICULT BIKE ROUTES: Cole Rd, Gowen Rd, Maple Grove Rd, Orchard St, Pleasant Valley Rd
- BIKEWAYS: Hollandale-Targee (Design 2023)

### ADOPTED PLANS

- Syringa Valley Specific Plan (2016)
- Southwest Community Comprehensive Plan (1984)

### **BLUEPRINT BOISE ACTIVITY CENTERS**

- Boise Spectrum
- Lake Hazel and Maple Grave

# Southwest Ada County Alliance

**NEIGHBORHOOD ASSOCIATION** 

### **NEIGHBORHOOD NUMBERS**

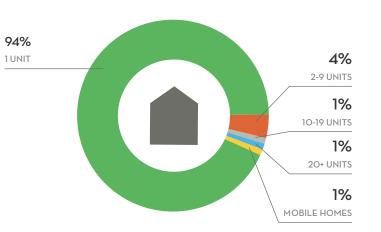
2	NEIGHBO POPUL	ATION PO	DF CITYWIDE OPULATION
		SWACA	CITYWIDE
Å.	% POP CHANGE (2010-2019)	26%	13%
T A	MEDIAN AGE	36.5	37.2
	AVERAGE HOUSEHOLD SIZE	2.94	2.35
	MEDIAN HOUSEHOLD INCOME	\$79,654	\$55,029
	HIGH SCHOOL OR HIGHER	96%	94.9%
	BACHELOR'S DEGREE OR HIGHER	35%	43.2%
	% MINORITY	16%	17.6%

SWAC	А		CITYO	F BOISE	
<u>YEARS</u> 80 +					
70 -79					
60-69					
50-59					
40-49				-	
30-39					
20-29					
10-19	_				
0-9					
0	%	5%	10%	15%	20%

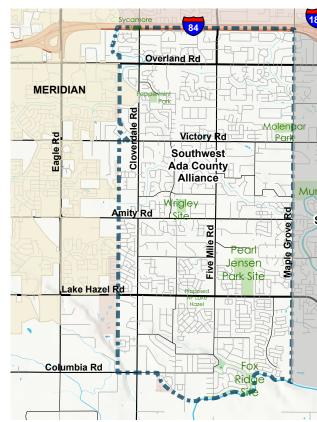
% OF POPULATION BY AGE GROUP



### % OF HOUSING UNITS BY HOUSING TYPE\*



### COMMUNITY ASSETS



### TRANSIT ROUTES

- R28 Cole/Victory
- R42 Happy Day to Towne Square Mall

### 

- BIKE LANES: Desert Ave, Hackamore Dr, Sea Breeze Way, Victory Rd
- DIFFICULT BIKE ROUTES: Cloverdale Rd, Five Mile Rd, Maple Grove Rd, Overland Rd
- BIKEWAYS: Hollandale-Targee (Design 2023)

## ENERGIZE OUR NEIGHBORHOODS INVESTMENT & PLANNING

Fiscal Years (FY)	# Projects	Total \$	4
1994-2004	0	\$-	•
2005-2015	4	\$159,800	
2016-2020	1	\$25,000	L
Total	5	\$184,800	•

### OWNER OCCUPIED 82% 56.1% HOUSING UNITS RENTER OCCUPIED 36.2% 14% HOUSING UNITS VACANT HOUSING 4% 8% UNITS MEDIAN HOME \$268,326 \$222,462 VALUE

AVERAGE AUTOS PER HOUSEHOLD	2.2	1.8
HOUSEHOLDS WITH 0 VEHICLES*	2%	6%
DRIVE ALONE COMMUTE TRIPS*	84%	79.7%

Sources: 2018 Esri Demographic & Market Estimates; 2019 VRT Routes; 2018 ACHD Bike Facilities, 2018 Ada County Tax Assessors Office, \*\*\*2013 Tree Canopy & Impervious Surface, \*2012-2016 American Community Survey

	1
	T
Bor	ah
	Í/X
Cole Rd	
CO CO	
goitio Site	
	472
South Cole	-14
Jun I	
FFK	
	-\
	)

SWACA	CITY
10.6	85
12%	14%
27%	6%
74%	69.8%
73.8	508.6
6%	21%
505	10,378
0.79	1.42
	10.6 12% 27% 74% 73.8 6% 505

Southwest Ada County Alliance NEIGHBORHOOD ASSOCIATION

<sup>+</sup>CVI measures the concentration of the arts sector for zip code 83709 & city.



### COMMUNITY SPACES

- PARKS: Peppermint Park, Molenaar Park
- LIBRARIES: Ada Community Library -Victory, Lake Hazel Branch Library
- SCHOOLS: Amity Elementary, CWI Ada County, Desert Sage Elementary, Lake Hazel Elementary, Lake Hazel Middle, Pepper Ridge Elementary

### ADOPTED PLANS

 Southwest Community Comprehensive Plan (1984)

### BLUEPRINT BOISE ACTIVITY CENTERS

- Lake Hazel and Five Mile
- Overland and Five Mile
- Overland and Maple Grove