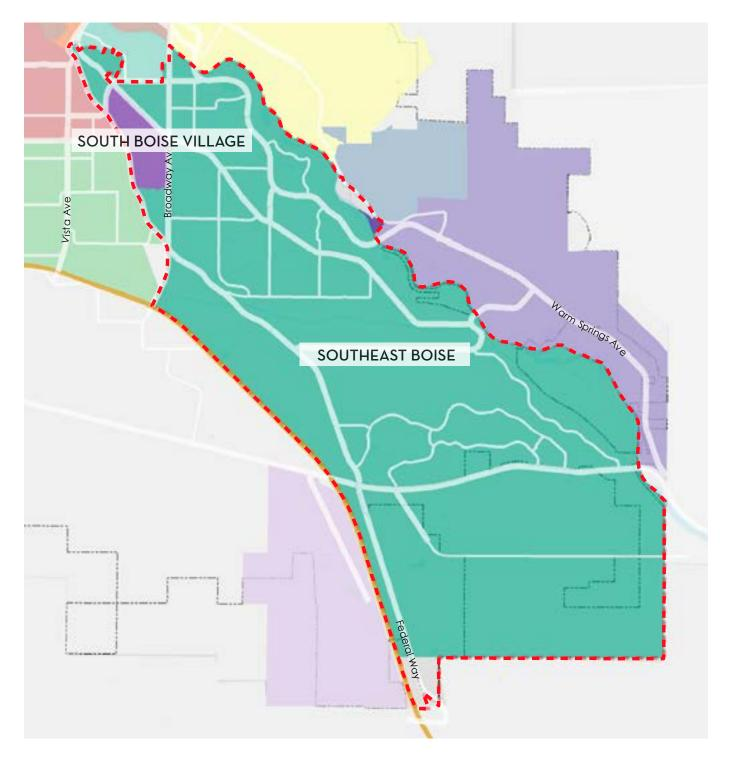
Southeast Planning Area NEIGHBORHOOD ASSOCIATIONS







GET IN TOUCH



SOUTH BOISE VILLAGE NEIGHBORHOOD ASSOCIATION sbvnaboise@gmail.com sbvnaboise.wixsite.com/sbvna



SOUTHEAST BOISE NEIGHBORHOOD ASSOCIATION sena@southeastboise.net southeastboise.org/

South Boise Village

NEIGHBORHOOD ASSOCIATION

NEIGHBORHOOD NUMBERS

NEIGHBORHOOD POPULATION 1,858 % OF CITYWIDE POPULATION 0.8%				
		SOUTH BOISE VILLAGE	CITYWIDE	
Å .	% POP CHANGE (2010-2019)	8%	13%	
T f	MEDIAN AGE	30.2	37.2	
	AVERAGE HOUSEHOLD SIZE	2.23	2.35	
	MEDIAN HOUSEHOLD INCOME	\$35,752	\$55,029	
	HIGH SCHOOL OR HIGHER	91%	94.9%	
	BACHELOR'S DEGREE OR HIGHER	25%	43.2%	
	% MINORITY	25%	17.6%	

44%

50%

6%

\$229,779

1.7

7%

72%

56.1%

36.2%

8%

\$222,462

1.8

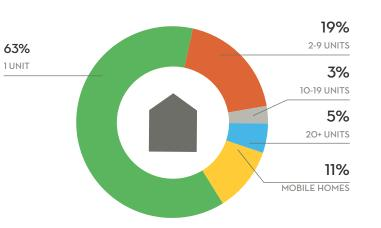
6%

79.7%

	POPUL/ H BOISE V			GROUP OF BOISE	
<u>YEARS</u> 80 +					
70 -79		_			
60-69					
50-59				•	
40-49				-	
30-39					
20-29					
10-19				•	
O-9					
C	9%	5%	10%	15%	20%

NEIGHBORHOOD HOUSING UNITS	% OF CITYWIDE HOUSING UNITS
886	0.8%

% OF HOUSING UNITS BY HOUSING TYPE*



COMMUNITY ASSETS



ENERGIZE OUR NEIGHBORHOODS INVESTMENT & PLANNING

Fiscal Y	ears (FY)	# Projects	Total \$	
1994-20)04	9	\$134,217	
2005-20)15	6	\$92,733	
2016-20)20	2	\$6,400	
Total		17	\$233,350	

Sources: 2018 Esri Demographic & Market Estimates; 2019 VRT Routes; 2018 ACHD Bike Facilities, 2018 Ada County Tax Assessors Office, ***2013 Tree Canopy & Impervious Surface, *2012-2016 American Community Survey

82 | Updated 03/2020

OWNER OCCUPIED

HOUSING UNITS

RENTER OCCUPIED

HOUSING UNITS

VACANT HOUSING

UNITS

MEDIAN HOME

VALUE

AVERAGE AUTOS

PER HOUSEHOLD

HOUSEHOLDS

WITH 0 VEHICLES* DRIVE ALONE

COMMUTE TRIPS*

	S(
	СА
	IMP SUF
	SIE CO
	l M SIE
	% (V
	BUS
	CF

Ŷ	SOUTH BOISE VILLAGE	СІТҮ		
SQUARE MILES	0.4	85		
TREE CANOPY***	30%	14%		
IMPERVIOUS SURFACE***	45%	6%		
SIDEWALK COVERAGE	41%	69.8%		
MILES MISSING SIDEWALK	7.1	508.6		
% OF LAND VACANT	0%	21%		
BUSINESSES	47	10,378		
CREATIVE VITALITY INDEX (CVI)*	1.62	1.42		
VI measures the concentration of the				

South Boise Village

⁺CVI measures the concentration of the arts sector for zip code 83706 & city.

• BIKE LANES: Boise Ave, Kootenai St, Protest Rd

lvywild

Park

$(\hat{\cdot},\hat{\cdot})$ COMMUNITY SPACES Ē PARKS: Manitou Park

ADOPTED PLANS

• NA

BLUEPRINT BOISE ACTIVITY CENTERS

• Broadway and Boise

Southeast Boise

NEIGHBORHOOD ASSOCIATION

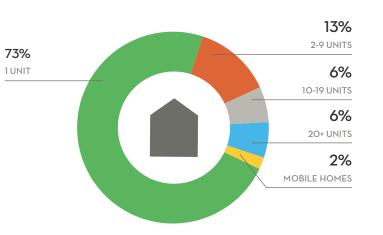
NEIGHBORHOOD NUMBERS

NEIGHBORHOOD POPULATION 36,679 % OF CITYWIDE POPULATION 15.6%			
		SOUTHEAST BOISE	CITYWIDE
Å 1	% POP CHANGE (2010-2019)	12%	13%
T	MEDIAN AGE	34.5	37.2
	AVERAGE HOUSEHOLD SIZE	2.24	2.35
	MEDIAN HOUSEHOLD INCOME	\$63,264	\$55,029
	HIGH SCHOOL OR HIGHER	97%	94.9%
	BACHELOR'S DEGREE OR HIGHER	50%	43.2%
	% MINORITY	18%	17.6%

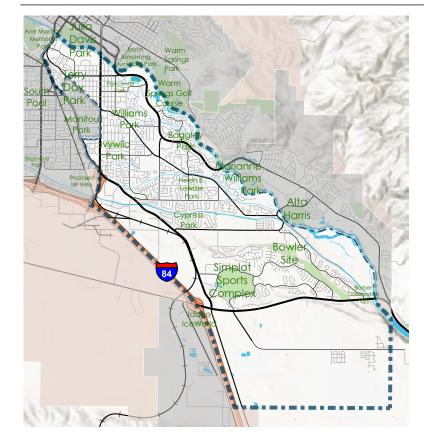
	POPUL HEAST B					
<u>YEARS</u> 80 +						
70 -79						
60-69						
50-59						
40-49						
30-39						
20-29						
10-19						
0-9						
C	0% 5	i% 1	0%	15%	20%	25%



% OF HOUSING UNITS BY HOUSING TYPE*



COMMUNITY ASSETS



TRANSIT ROUTES

- R1 Harris Ranch
 R29 Overland via Parkcenter • Intercounty:
- R2 Broadway R40/43/45

BIKE FACILITIES

- 50 • BIKE LANES: Bergeson, Boise, Bown, Gekeler, Grand Forest, Lake Forest, Lincoln, Linden, Mimosa, Parkcenter, Pennsylvania, Yamhill, Protest, Quamash, River Run, Surprise, Technology, University
 - DIFFICULT BIKE ROUTES: Amity, Apple, Beacon, Broadway, Capitol, Gowen, Hwy 21
 - BIKEWAYS: Columbia Village (2024)

ENERGIZE OUR NEIGHBORHOODS INVESTMENT & PLANNING

Fiscal Years (FY)	# Projects	Total \$	
1994-2004	15	\$288,475	
2005-2015	28	\$485,117	
2016-2020	0	\$-	
Total	43	\$773,592	

OWNER OCCUPIED 55% 56.1% HOUSING UNITS RENTER OCCUPIED 36.2% 38% HOUSING UNITS VACANT HOUSING 7% 8% UNITS MEDIAN HOME \$287.679 \$222,462 VALUE

AVERAGE AUTOS PER HOUSEHOLD	N/A	1.8
HOUSEHOLDS WITH 0 VEHICLES*	5%	6%
DRIVE ALONE COMMUTE TRIPS*	80%	79.7%

Sources: 2018 Esri Demographic & Market Estimates; 2019 VRT Routes; 2018 ACHD Bike Facilities, 2018 Ada County Tax Assessors Office, ***2013 Tree Canopy & Impervious Surface, *2012-2016 American Community Survey

HBO RHOOD least Boise ASSOCIATION

Ŷ	SOUTH- EAST BOISE	СІТҮ
SQUARE MILES	15.9	85
TREE CANOPY***	12%	14%
IMPERVIOUS SURFACE***	26%	6%
SIDEWALK COVERAGE	76%	69.8%
MILES MISSING SIDEWALK	57.8	508.6
% OF LAND VACANT	31%	21%
BUSINESSES	1,028	10,378
CREATIVE VITALITY INDEX (CVI)*	1.34	1.42

⁺CVI measures the concentration of the arts sector for zip code 83706 & city.

COMMUNITY SPACES

- PARKS: Baggley, Cypress, Helen B. Lowde, Ivywild, Kroeger, Parkcenter & Williams Parks, Simplot Sports Complex, Barber Observation Point, Oregon Trail Sites
- LIBRARIES: Albertsons Library BSU, Library! At Bown Crossing
- SCHOOLS: Boise State University, Garfield Elem, Liberty Elem, Riverside Elem, Trail Wind Elem, Les Bois Junior High, Timberline High, Sage International

ADOPTED PLANS

- Original South Boise Neighborhood Plan (2003)
- Oregon Trail Parkway Plan (2001)

BLUEPRINT BOISE ACTIVITY CENTERS

- Boise and Apple
- Boise and Eckert
- Boise and Norfolk
- Boise and Protest
- Broadway and Boise
- Federal Way and Gowen (Micron)
- Lake Forest and Grand Forest