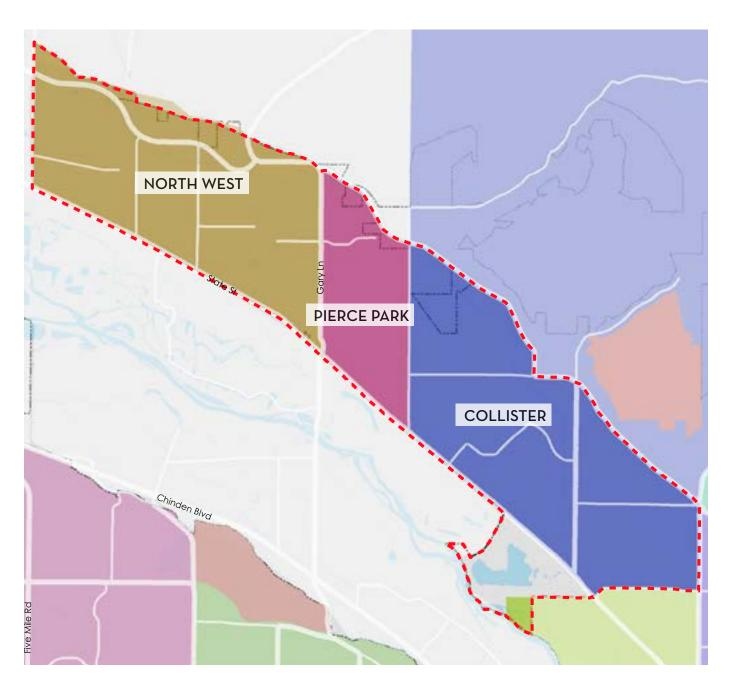
Northwest Planning Area

NEIGHBORHOOD ASSOCIATIONS









GET IN TOUCH

president@collistercna.org www.collistercna.org/

PIERCE PARK NEIGHBORHOOD ASSOCIATION NEIGHBORHOOD ASSOCIATION pierceparkna.org/

NORTH WEST NEIGHBORHOOD ASSOCIATION pierceparkneighborhood@gmail.com nwneighborhoodassociation@gmail.com www.nwneighborhoodassociation.com

72 | Updated 03/2020 Updated 03/2020 | 73

Collister

NEIGHBORHOOD ASSOCIATION

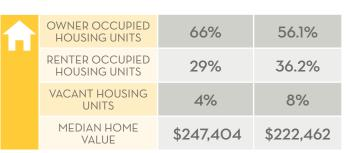
NEIGHBORHOOD NUMBERS



NEIGHBORHOOD POPULATION

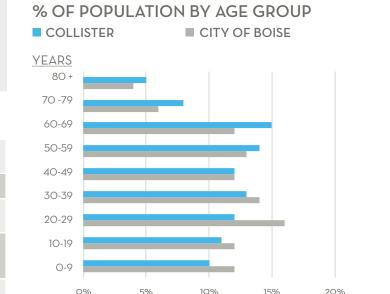
% OF CITYWIDE POPULATION

COLLISTER CITYWIDE % POP CHANGE 8% 13% (2010-2019) MEDIAN AGE 43 37.2 **AVERAGE** 2.35 2.26 **HOUSEHOLD SIZE** MEDIAN \$60.848 \$55.029 HOUSEHOLD INCOME HIGH SCHOOL 93% 94.9% OR HIGHER **BACHELOR'S** 43% 43.2% **DEGREE OR** HIGHER % MINORITY 13% 17.6%



AVERAGE AUTOS PER HOUSEHOLD	NA	1.8
HOUSEHOLDS WITH 0 VEHICLES*	3%	6%
DRIVE ALONE COMMUTE TRIPS*	80%	79.7%

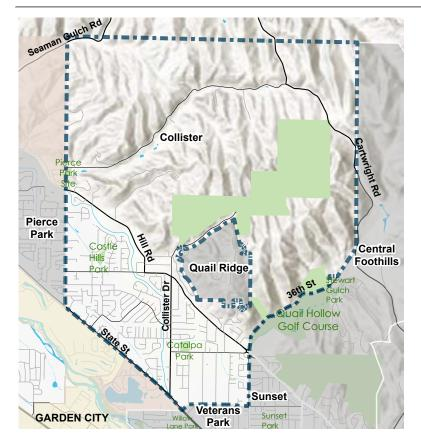
Sources: 2019 Esri Demographic & Market Estimates; 2019 VRT Routes; 2018 ACHD Bike Facilities, 2018 Ada County Tax Assessors Office, ***2013 Tree Canopy & Impervious Surface, *2012-2016 American Community Survey



% OF HOUSING UNITS BY HOUSING TYPE*



COMMUNITY ASSETS



P	COLL- ISTER	CITY
SQUARE MILES	7.8	85
TREE CANOPY***	7%	14%
IMPERVIOUS SURFACE***	9%	6%
SIDEWALK COVERAGE	56%	69.8%
MILES MISSING SIDEWALK	26.3	508.6
% OF LAND VACANT	47.8%	21%
BUSINESSES	182	10,378
CREATIVE VITALITY INDEX (CVI)*	0.64	1.42

*CVI measures the concentration of the arts sector for zip code 83703 & city.



TRANSIT ROUTES

- R10 Hill Road
- R9 State Street



BIKE FACILITIES

- BIKE LANES: 36th St, Cartwright Rd, Castle Dr. Catalpa Dr. Pierce Park
- DIFFICULT BIKE ROUTES: Hill Rd. State St
- BIKEWAYS: NW Boise Horseshoe Bend / 36th (2023)



COMMUNITY SPACES

- PARKS: Castle Hills Park, Catalpa Park, Owens Park, Polecat Gulch Reserve
- LIBRARIES: Library! At Collister
- SCHOOLS: Challenger Schools, Collister Elementary, Cynthia Mann Elementary, Hillside Academy Inc, Pierce Park Academy

ENERGIZE OUR NEIGHBORHOODS INVESTMENT & PLANNING

Fiscal Years (FY)	# Projects	Total \$
1994-2004	10	\$145,900
2005-2015	11	\$150,065
2016-2020	3	\$24,400
Total	24	\$320,365

ADOPTED PLANS

- Collister Neighborhood Plan (2007)
- Sycamore Neighborhood Plan (1998)

BLUEPRINT BOISE ACTIVITY CENTERS

- Hill and 36th
- State and Collister

74 | Updated 03/2020 Updated 03/2020 | 75

North West

NEIGHBORHOOD ASSOCIATION

NEIGHBORHOOD NUMBERS

NEIG PC 5

NEIGHBORHOOD POPULATION 5,469

% OF CITYWIDE POPULATION 2.3%

NORTH WEST CITYWIDE % POP CHANGE 45% 13% (2010-2019) MEDIAN AGE 41.2 37.2 **AVERAGE** 2.35 2.46 **HOUSEHOLD SIZE** MEDIAN \$55.246 \$55.029 HOUSEHOLD INCOME HIGH SCHOOL 94% 94.9% OR HIGHER BACHELOR'S 46% 43.2% **DEGREE OR** HIGHER 14% 17.6% % MINORITY

OWNER OCCUPIED HOUSING UNITS	61%	56.1%
RENTER OCCUPIED HOUSING UNITS	33%	36.2%
VACANT HOUSING UNITS	6%	8%
MEDIAN HOME VALUE	\$239,207	\$222,462

AVERAGE AUTOS PER HOUSEHOLD	1.7	1.8
HOUSEHOLDS WITH 0 VEHICLES *	1%	6%
DRIVE ALONE COMMUTE TRIPS*	80%	79.7%

Sources: 2019 Esri Demographic & Market Estimates; 2019 VRT Routes; 2018 ACHD Bike Facilities, 2018 Ada County Tax Assessors Office, ***2013 Tree Canopy & Impervious Surface, *2012-2016 American Community Survey

% OF POPULATION BY AGE GROUP NORTH WEST CITY OF BOISE YEARS 80 + 70 - 79 60 - 69 50 - 59 40 - 49 30 - 39 20 - 29 10 - 19 0 - 9 0 - 5% 10 % 15% 20%

% OF HOUSING UNITS BY HOUSING TYPE*

NEIGHBORHOOD

HOUSING UNITS

% OF CITYWIDE

HOUSING UNITS



COMMUNITY ASSETS



4	NORTH WEST	CITY
SQUARE MILES	1.6	85
TREE CANOPY***	12%	14%
IMPERVIOUS SURFACE***	28%	6%
SIDEWALK COVERAGE	65%	69.8%
MILES MISSING SIDEWALK	13.3	508.6
% OF LAND VACANT	12.4%	21%
BUSINESSES	85	10,378
CREATIVE VITALITY INDEX (CVI) ⁺	0.84	1.42

⁺CVI measures the concentration of the arts sector for zip code 83714 & city.



TRANSIT ROUTES

- R12 Maple Grove
- R9 State Street



BIKE FACILITIES

- BIKE LANES: Gary Ln, Hill Pkwy
- DIFFICULT BIKE ROUTES: Glenwood St, Hill Rd, Horseshoe Bend Rd, State St
- BIKEWAYS: NW Boise -Horseshoe Bend / 36th (2023)



COMMUNITY SPACES

- PARKS: Magnolia Park, Optimist Youth Sports Complex
- SCHOOLS: Entheos
 Academy, Riverglen Jr
 High, Rolling Hills Public
 Charter, Shadow Hills
 Elementary

ENERGIZE OUR NEIGHBORHOODS INVESTMENT & PLANNING

Fiscal Years (FY)	# Projects	Total \$
1994-2004	3	\$3,880
2005-2015	1	\$22,615
2016-2020	2	\$134,000
Total	6	\$160,495

ADOPTED PLANS

• Northwest Neighborhood Plan (in progress)

BLUEPRINT BOISE ACTIVITY CENTERS

State and Glenwood/Gary

76 | Updated 03/2020 Updated 03/2020 | 77

Pierce Park

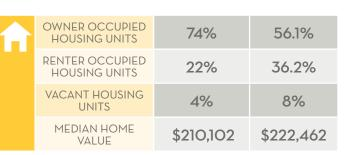
NEIGHBORHOOD ASSOCIATION

NEIGHBORHOOD NUMBERS

NEIGHBORHOOD POPULATION 2.713

% OF CITYWIDE POPULATION 1.2%

		PIERCE PARK	CITYWIDE
i	% POP CHANGE (2010-2019)	13%	13%
	MEDIAN AGE	41.4	37.2
	AVERAGE HOUSEHOLD SIZE	2.19	2.35
	MEDIAN HOUSEHOLD INCOME	\$52,436	\$55,029
	HIGH SCHOOL OR HIGHER	94%	94.9%
	BACHELOR'S DEGREE OR HIGHER	28%	43.2%
	% MINORITY	15%	17.6%



AVERAGE AUTOS PER HOUSEHOLD	1.7	1.8
HOUSEHOLDS WITH 0 VEHICLES*	1%	6%
DRIVE ALONE COMMUTE TRIPS*	85%	79.7%

Sources: 2019 Esri Demographic & Market Estimates; 2019 VRT Routes; 2018 ACHD Bike Facilities, 2018 Ada County Tax Assessors Office, ***2013 Tree Canopy & Impervious Surface, *2012-2016 American Community Survey



% OF HOUSING UNITS BY HOUSING TYPE*



COMMUNITY ASSETS



-	PIERCE PARK	CITY
SQUARE MILES	0.6	85
TREE CANOPY***	19%	14%
IMPERVIOUS SURFACE***	35%	6%
SIDEWALK COVERAGE	91%	69.8%
MILES MISSING SIDEWALK	1.7	508.6
% OF LAND VACANT	1.9%	21%
BUSINESSES	89	10,378
CREATIVE VITALITY INDEX (CVI)*	0.84	1.42

⁺CVI measures the concentration of the arts sector for zip code 83714 & city.



TRANSIT ROUTES

- R10 Hill Road
- R12 Maple Grove
- R9 State Street



BIKE FACILITIES

- BIKE LANES: Gary Ln, Hill Pkwy, Pierce Park Ln
- DIFFICULT BIKE ROUTES: Glenwood St, Hill Rd, State St
- BIKEWAYS: NW Boise -Horseshoe Bend / 36th (2023)



COMMUNITY SPACES

• SCHOOLS: Pierce Park Elementary

ENERGIZE OUR NEIGHBORHOODS INVESTMENT & PLANNING

Fiscal Years (FY)	# Projects	Total \$
1994-2004	0	\$-
2005-2015	0	\$-
2016-2020	1	\$136,100
Total	1	\$136,100

ADOPTED PLANS

• NA

BLUEPRINT BOISE ACTIVITY CENTERS

State and Glenwood/Gary

78 | Updated 03/2020 | 79