North/East Ends Planning Area

NEIGHBORHOOD ASSOCIATIONS

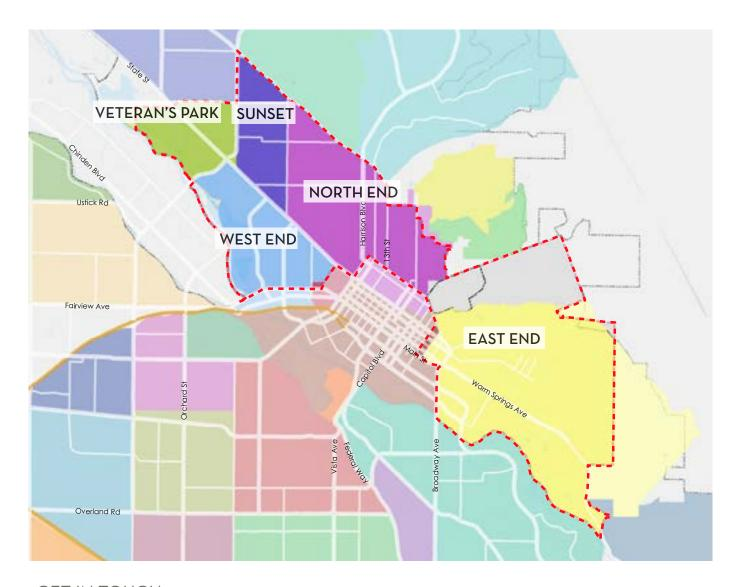












GET IN TOUCH



NEIGHBORHOOD ASSOCIATION
EastEndBoise@Gmail.com
www.eastendboise.com/



VETERAN'S PARK
NEIGHBORHOOD ASSOCIATION
vpnaboise@gmail.com
www.vpnaboise.org



NORTH END
NEIGHBORHOOD ASSOCIATION
board@northendboise.org
www.northendboise.org/



WEST END
NEIGHBORHOOD ASSOCIATION
westendboise@gmail.com
westendboise.org/



SUNSET
NEIGHBORHOOD ASSOCIATION
sunsetna83703@gmail.com
www.sunsetboise.org

East End

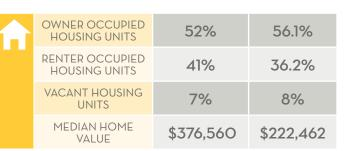
NEIGHBORHOOD ASSOCIATION

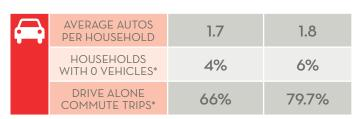
NEIGHBORHOOD NUMBERS

NEIGHBORHOOD POPULATION

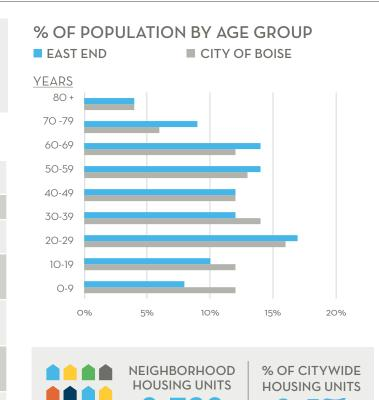
% OF CITYWIDE POPULATION 3.3%

	EAST END	CITYWIDE
% POP CHANGE (2010-2019)	24%	13%
MEDIAN AGE	43	37.2
AVERAGE HOUSEHOLD SIZE	2.15	2.35
MEDIAN HOUSEHOLD INCOME	\$68,131	\$55,029
HIGH SCHOOL OR HIGHER	98%	94.9%
BACHELOR'S DEGREE OR HIGHER	64%	43.2%
% MINORITY	12%	17.6%





Sources: 2019 Esri Demographic & Market Estimates; 2019 VRT Routes; 2018 ACHD Bike Facilities, 2018 Ada County Tax Assessors Office, ***2013 Tree Canopy & Impervious Surface, *2012-2016 American Community Survey



% OF HOUSING UNITS BY HOUSING TYPE*



COMMUNITY ASSETS



~	EAST END	CITY
SQUARE MILES	3.7	85
TREE CANOPY***	19%	14%
IMPERVIOUS SURFACE***	21%	6%
SIDEWALK COVERAGE	77%	69.8%
MILES MISSING SIDEWALK	13.6	508.6
% OF LAND VACANT	7%	21%
BUSINESSES	348	10,378
CREATIVE VITALITY INDEX (CVI)*	0.5	1.42

*CVI measures the concentration of the arts sector for zip code 83712 & city.



TRANSIT ROUTES

- R16 VA/Hyde Park
- R17 Warm Springs
- R2 Broadway
- R45 BSU Express



BIKE FACILITIES

- BIKE LANES: Front St, Park Blvd, State St, Warm Springs Ave
- DIFFICULT BIKE ROUTES: Avenue B Ave, Broadway Ave, Fort St
- BIKEWAYS: Bannock St (2024)



COMMUNITY SPACES

- PARKS: Aldape Park, Chief Eagle Eye Reserve, Eagle Rock Park, Foothills East Park, Foothills East Reserve, Fort Boise Park, Kristin Armstrong Muncipal Park, Laura Moore Cunningham Arboretum, Natatorium, Pioneer Cemetery, Warm Springs Park
- SCHOOLS: Adams Elementary, Roosevelt Elementary

ENERGIZE OUR NEIGHBORHOODS INVESTMENT & PLANNING

Fiscal Years (FY)	# Projects	Total \$
1994-2004	9	\$187,260
2005-2015	18	\$480,408
2016-2020	4	\$95,750
Total	22	\$763,418

ADOPTED PLANS

- East End Neighborhood Plan (2019)
- St. Luke's Master Plan (2015)
- Fort Boise Concept Study (2014)
- East End Neighborhood Policy Guide (1999)

BLUEPRINT BOISE ACTIVITY CENTERS

- Fort Boise
- Reserve Street Armory
- Warm Springs and M&W Market

North End

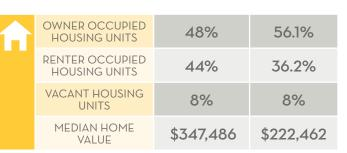
NEIGHBORHOOD ASSOCIATION

NEIGHBORHOOD NUMBERS

NEIGHBORHOOD POPULATION

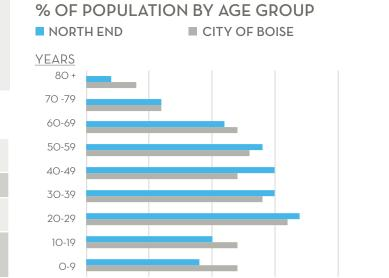
% OF CITYWIDE POPULATION 4.4%

	NORTH END	CITYWIDE
% POP CHANGE (2010-2019)	4%	13%
MEDIAN AGE	39.2	37.2
AVERAGE HOUSEHOLD SIZE	1.96	2.35
MEDIAN HOUSEHOLD INCOME	\$52,321	\$55,029
HIGH SCHOOL OR HIGHER	96%	94.9%
BACHELOR'S DEGREE OR HIGHER	53%	43.2%
% MINORITY	11%	17.6%



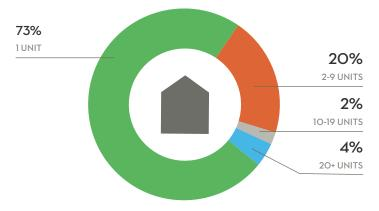
AVERAGE AUTOS PER HOUSEHOLD	1.6	1.8
HOUSEHOLDS WITH 0 VEHICLES*	6%	6%
DRIVE ALONE COMMUTE TRIPS*	73%	79.7%

Sources: 2019 Esri Demographic & Market Estimates; 2019 VRT Routes; 2018 ACHD Bike Facilities, 2018 Ada County Tax Assessors Office, ***2013 Tree Canopy & Impervious Surface, *2012-2016 American Community Survey

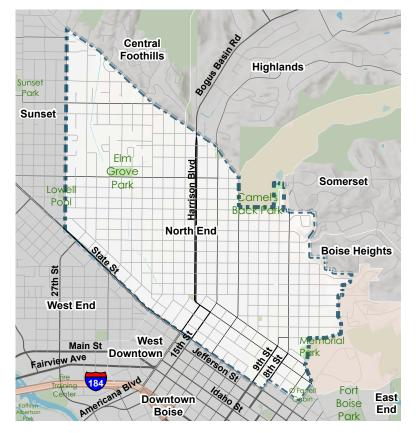




% OF HOUSING UNITS BY HOUSING TYPE*



COMMUNITY ASSETS



4	NORTH END	CITY
SQUARE MILES	1.7	85
TREE CANOPY***	34%	14%
IMPERVIOUS SURFACE***	52%	6%
SIDEWALK COVERAGE	80%	69.8%
MILES MISSING SIDEWALK	16.5	508.6
% OF LAND VACANT	0.4%	21%
BUSINESSES	402	10,378
CREATIVE VITALITY INDEX (CVI)*	5.77	1.42

⁺CVI measures the concentration of the arts sector for zip code 83702 & city.



TRANSIT ROUTES

- R10 Hill Road
- R16 VA/Hyde Park
- R9 State Street



BIKE FACILITIES

- BIKE LANES: 10th St. 11th St. 15th St. 16th St, 23rd St, 27th St, Boise Hills Dr, Hill Rd, 15th St
- BIKEWAYS: 11th St (2022)



COMMUNITY SPACES

- PARKS: Camel's Back Park, Dewey Park, Elm Grove Park, Gordon S. Bowen Park, McAuley Park
- SCHOOLS: Boise Senior High, Longfellow Elementary, Marian Pritchett - Booth HS, North Junior High, St Joseph's, St Mary's, Washington Elementary

ENERGIZE OUR NEIGHBORHOODS INVESTMENT & PLANNING

Fiscal Years (FY)	# Projects	Total \$
1994-2004	14	\$206,550
2005-2015	16	\$231,772
2016-2020	7	\$164,600
Total	37	\$602,922

ADOPTED PLANS

- North End Neighborhood Plan (in progress)
- 30th Street Master Plan (2012)
- North End Policy Guide (1999)

BLUEPRINT BOISE ACTIVITY CENTERS

- Hyde Park
- Hill and Bogus Basin
- State and Whitewater Park

Sunset

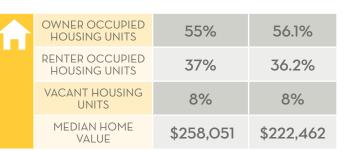
NEIGHBORHOOD ASSOCIATION

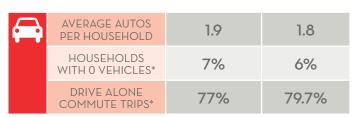
NEIGHBORHOOD NUMBERS

NEIGHBORHOOD POPULATION

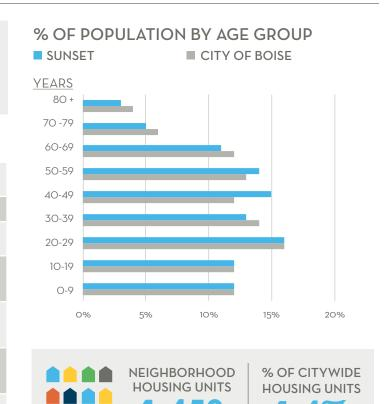
% OF CITYWIDE POPULATION

		SUNSET	CITYWIDE
4	% POP CHANGE (2010-2019)	7%	13%
Π 📅	MEDIAN AGE	38.4	37.2
	AVERAGE HOUSEHOLD SIZE	2.25	2.35
	MEDIAN HOUSEHOLD INCOME	\$57,071	\$55,029
	HIGH SCHOOL OR HIGHER	97%	94.9%
	BACHELOR'S DEGREE OR HIGHER	45%	43.2%
	% MINORITY	17%	17.6%

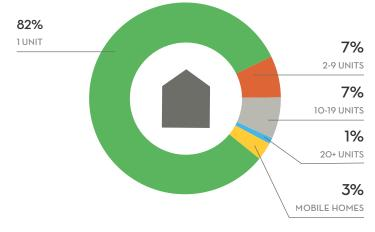




Sources: 2019 Esri Demographic & Market Estimates; 2019 VRT Routes; 2018 ACHD Bike Facilities, 2018 Ada County Tax Assessors Office, ***2013 Tree Canopy & Impervious Surface, *2012-2016 American Community Survey



% OF HOUSING UNITS BY HOUSING TYPE*



COMMUNITY ASSETS



4	SUNSET	CITY
SQUARE MILES	0.6	85
TREE CANOPY***	29%	14%
IMPERVIOUS SURFACE***	41%	6%
SIDEWALK COVERAGE	29%	69.8%
MILES MISSING SIDEWALK	17.6	508.6
% OF LAND VACANT	0.6%	21%
BUSINESSES	67	10,378
CREATIVE VITALITY INDEX (CVI)*	0.39	1.42

⁺CVI measures the concentration of the arts sector for zip code 83703 & city.



TRANSIT ROUTES

• R10 Hill Road

• R9 State Street



BIKE FACILITIES

BIKE LANES: 36th St, Hill Rd, Whitewater Park Blvd



COMMUNITY SPACES

- PARKS: Lowell Pool, Sunset Park
- LIBRARIES: NA
- SCHOOLS: Lowell Elementary

ENERGIZE OUR NEIGHBORHOODS INVESTMENT & PLANNING

Fiscal Years (FY)	# Projects	Total \$
1994-2004	4	\$76,500
2005-2015	0	-
2016-2020	5	\$187,985
Total	9	\$264,485

ADOPTED PLANS

- 30th Street Master Plan (2012)
- Sunset Neighborhood Plan (in progress)

BLUEPRINT BOISE ACTIVITY CENTERS

- State and Whitewater Park
- Hill and 36th

Veteran's Park

NEIGHBORHOOD ASSOCIATION

NEIGHBORHOOD NUMBERS

NEIGHBORHOOD POPULATION 2.140

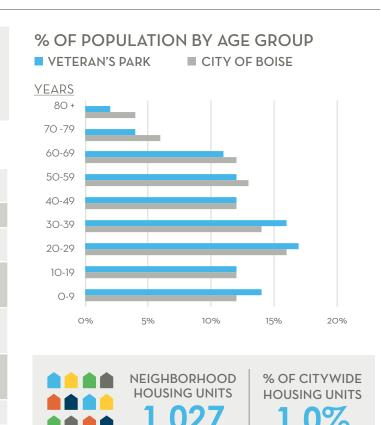
% OF CITYWIDE POPULATION 0.9%

VETERAN'S PARK CITYWIDE % POP CHANGE 8% 13% (2010-2019) MEDIAN AGE 34.6 37.2 **AVERAGE** 2.23 2.35 **HOUSEHOLD SIZE** MEDIAN \$46.921 \$55.029 HOUSEHOLD INCOME HIGH SCHOOL 91% 94.9% OR HIGHER BACHELOR'S 42% 43.2% DEGREE OR HIGHER 17.6% % MINORITY 23%

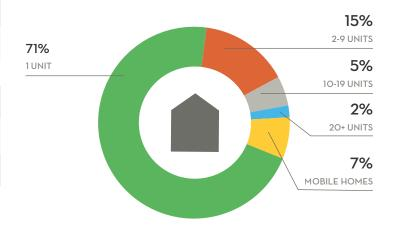
OWNER OCCUPIED HOUSING UNITS	47%	56.1%
RENTER OCCUPIED HOUSING UNITS	46%	36.2%
VACANT HOUSING UNITS	7%	8%
MEDIAN HOME VALUE	\$171,257	\$222,462

AVERAGE AUTOS PER HOUSEHOLD	1.6	1.8
HOUSEHOLDS WITH 0 VEHICLES*	1%	6%
DRIVE ALONE COMMUTE TRIPS*	85%	79.7%

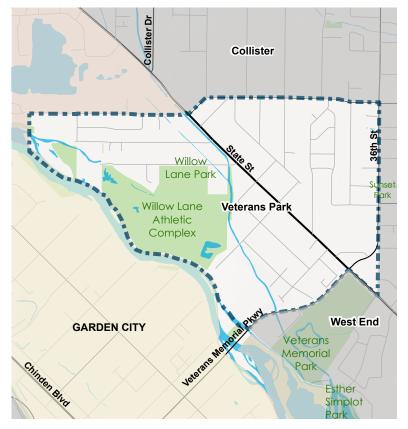
Sources: 2019 Esri Demographic & Market Estimates; 2019 VRT Routes; 2018 ACHD Bike Facilities, 2018 Ada County Tax Assessors Office, ***2013 Tree Canopy & Impervious Surface, *2012-2016 American Community Survey



% OF HOUSING UNITS BY HOUSING TYPE*



COMMUNITY ASSETS



•	VET- ERANS PARK	CITY
SQUARE MILES	0.6	85
TREE CANOPY***	30%	14%
IMPERVIOUS SURFACE***	28%	6%
SIDEWALK COVERAGE	36%	69.8%
MILES MISSING SIDEWALK	8.6	508.6
% OF LAND VACANT	1%	21%
BUSINESSES	86	10,378
CREATIVE VITALITY INDEX (CVI)*	0.39	1.42

⁺CVI measures the concentration of the arts sector for zip code 83703 & city.



TRANSIT ROUTES

• R10 Hill Road

R9 State Street



• BIKE LANES: 36th St

• DIFFICULT BIKE ROUTES: State St, Veterans Memorial Pkwy

• BIKEWAYS: NW Boise -Horseshoe Bend / 36th (2023)



COMMUNITY SPACES

 PARKS: Willow Lane Park & Athletic Complex

• SCHOOLS: William Howard Taft Elementary

ENERGIZE OUR NEIGHBORHOODS INVESTMENT & PLANNING

Fisca	l Years (FY)	# Projects	Total \$
1994	-2004	4	\$150,820
2005	-2015	7	\$137,420
2016-	-2020	2	\$49,700
Total		13	\$337,940

ADOPTED PLANS

 Veteran's Park Neighborhood Policy Guide (1999)

BLUEPRINT BOISE ACTIVITY CENTERS

• NA

West End

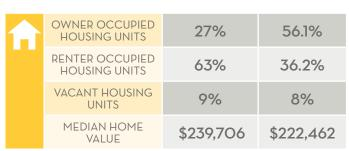
NEIGHBORHOOD ASSOCIATION

NEIGHBORHOOD NUMBERS

NEIGHBORHOOD POPULATION

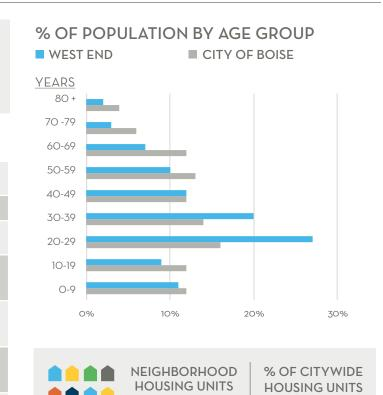
% OF CITYWIDE **POPULATION**

WEST END CITYWIDE % POP CHANGE 4% 13% (2010-2019) MEDIAN AGE 31.3 37.2 AVERAGE 2.08 2.35 **HOUSEHOLD SIZE** MEDIAN \$41.575 \$55.029 HOUSEHOLD INCOME HIGH SCHOOL 98% 94.9% OR HIGHER **BACHELOR'S** 38% 43.2% **DEGREE OR** HIGHER % MINORITY 24% 17.6%

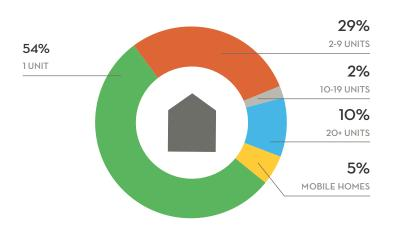


AVERAGE AUTOS PER HOUSEHOLD	1.3	1.8
HOUSEHOLDS WITH 0 VEHICLES*	17%	6%
DRIVE ALONE COMMUTE TRIPS*	71%	79.7%

Sources: 2019 Esri Demographic & Market Estimates; 2019 VRT Routes; 2018 ACHD Bike Facilities, 2018 Ada County Tax Assessors Office, ***2013 Tree Canopy & Impervious Surface, *2012-2016 American Community Survey



% OF HOUSING UNITS BY HOUSING TYPE*



COMMUNITY ASSETS



•	WEST END	CITY
SQUARE MILES	1	85
TREE CANOPY***	21%	14%
IMPERVIOUS SURFACE***	40%	6%
SIDEWALK COVERAGE	88%	69.8%
MILES MISSING SIDEWALK	3.4	508.6
% OF LAND VACANT	1.8%	21%
BUSINESSES	200	10,378
CREATIVE VITALITY INDEX (CVI)*	0.39	1.42

⁺CVI measures the concentration of the arts sector for zip code 83703 & city.



TRANSIT ROUTES

- R11 Garden City
- R43 Caldwell Express
- R6 Orchard
- R7A Fairview Ustick
- R7B Fairview Towne Sauare Mall
- R8x Five Mile Chinden
- R9 State Street

BIKE FACILITIES

- BIKE LANES: 23rd St, 27th St, 36th St, Fairview Ave, Front St, Main St, Whitewater Park Blvd
- DIFFICULT BIKE ROUTES: State St, Veterans Memorial Pkwy
- BIKEWAYS: Pleasanton Ave (2024)



COMMUNITY SPACES

- PARKS: Bernardine Quinn Riverside Park, Esther Simplot Park, Fairview Park Whitewater Park, Veteran's Memorial Park
- SCHOOLS: Madison Early Childhood Ctr, Whittier Elementary

ENERGIZE OUR NEIGHBORHOODS INVESTMENT & PLANNING

Fiscal Years (FY)	# Projects	Total \$
1994-2004	0	-
2005-2015	0	_
2016-2020	1	\$30,000
Total	1	\$30,000

ADOPTED PLANS

• 30th Street Master Plan (2012)

BLUEPRINT BOISE ACTIVITY CENTERS

- Jerry's 27th Street Market
- Main and Whitewater Park
- State and 21st
- State and Whitewater Park