
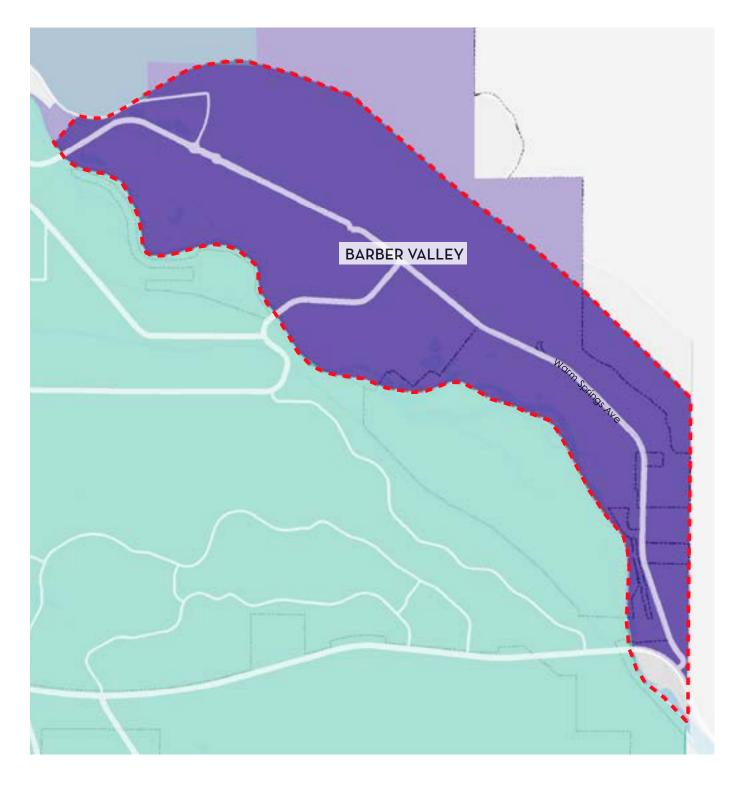
# Barber Valley Planning Area NEIGHBORHOOD ASSOCIATIONS









#### GET IN TOUCH



BARBER VALLEY NEIGHBORHOOD ASSOCIATION board@bvnaboise.org www.bvnaboise.org/

# **Barber Valley NEIGHBORHOOD ASSOCIATION**

# **NEIGHBORHOOD NUMBERS**

2	NEIGHBC POPUL 5,2	ATION PO	DF CITYWIDE OPULATION 2.3%
		BARBER VALLEY	CITYWIDE
1	% POP CHANGE (2010-2019)	66%	13%
₩.	MEDIAN AGE	42.1	37.2
	AVERAGE HOUSEHOLD SIZE	2.47	2.35
	MEDIAN HOUSEHOLD INCOME	\$115,668	\$55,029
	HIGH SCHOOL OR HIGHER	98%	94.9%
	BACHELOR'S DEGREE OR HIGHER	64%	43.2%
	% MINORITY	12%	17.6%

88%

7%

5%

\$368,307

2.1

0%

74%

56.1%

36.2%

8%

\$222,462

1.8

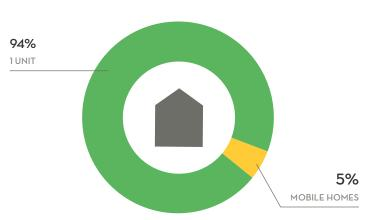
6%

79.7%

				GROU	)
BARB	ER VALLE	Y		BOISE	
<u>YEARS</u> 80 +					
70 -79					
60-69					
50-59				_	
40-49					
30-39					
20-29					
10-19				-	
O-9					
0	%	5%	10%	15%	209

NEIGHBORHOOD % OF CITYWIDE HOUSING UNITS HOUSING UNITS 2%

## % OF HOUSING UNITS BY HOUSING TYPE\*



# **COMMUNITY ASSETS**



**TRANSIT ROUTES** • R1 Harris Ranch via Parkcenter

- **BIKE FACILITIES** • BIKE LANES: Barber, Barber Valley, Eckert, Harris Ranch, Milspur, Old Hickory, Parkcenter, Timbersaw, Warm Springs, Wolf
- Tree Hwy 21

50

# **ENERGIZE OUR NEIGHBORHOODS INVESTMENT & PLANNING**

Fiscal Years (FY)	# Of Projects	Total \$	A
1994-2004	1	\$2,780	
2005-2015	0	-	
2016-2020	3	\$51,200	Ŀ
Total	4	\$53,980	

Sources: 2019 Esri Demographic & Market Estimates; 2019 VRT Routes; 2018 ACHD Bike Facilities, 2018 Ada County Tax Assessors Office, \*\*\*2013 Tree Canopy & Impervious Surface, \*2012-2016 American Community Survey

18 | Updated 03/2020

OWNER OCCUPIED

HOUSING UNITS

**RENTER OCCUPIED** 

HOUSING UNITS

VACANT HOUSING

UNITS

MEDIAN HOME

VALUE

AVERAGE AUTOS

PER HOUSEHOLD

HOUSEHOLDS

WITH 0 VEHICLES\*

DRIVE ALONE

**COMMUTE TRIPS\*** 

Ŷ	BARBER VALLEY	СІТҮ
SQUARE MILES	3.9	85
TREE CANOPY***	5%	14%
IMPERVIOUS SURFACE***	8%	6%
SIDEWALK COVERAGE	87%	69.8%
MILES MISSING SIDEWALK	4.8	508.6
% OF LAND VACANT	44%	21%
BUSINESSES	41	10,378
CREATIVE VITALITY INDEX (CVI)*	0.66	1.42

## ... G - 1 HBO r e i NOOD ASSO 0 DCIATION

<sup>+</sup>CVI measures the concentration of the arts sector for zip code 83712 & city.

• DIFFICULT BIKE ROUTE:

#### COMMUNITY SPACES $(\hat{\cdot},\hat{\cdot})$

- PARKS: Marianne Williams Park, Peace Valley Overlook
- SCHOOLS: East Junior High School, Riverstone International

### ADOPTED PLANS

• Barber Valley Specific Plan (2007)

HT.

Harris Ranch Specific Plan (2007)

#### **BLUEPRINT BOISE ACTIVITY CENTERS**

- Warm Springs and Eckert
- Warm Springs and Parkcenter