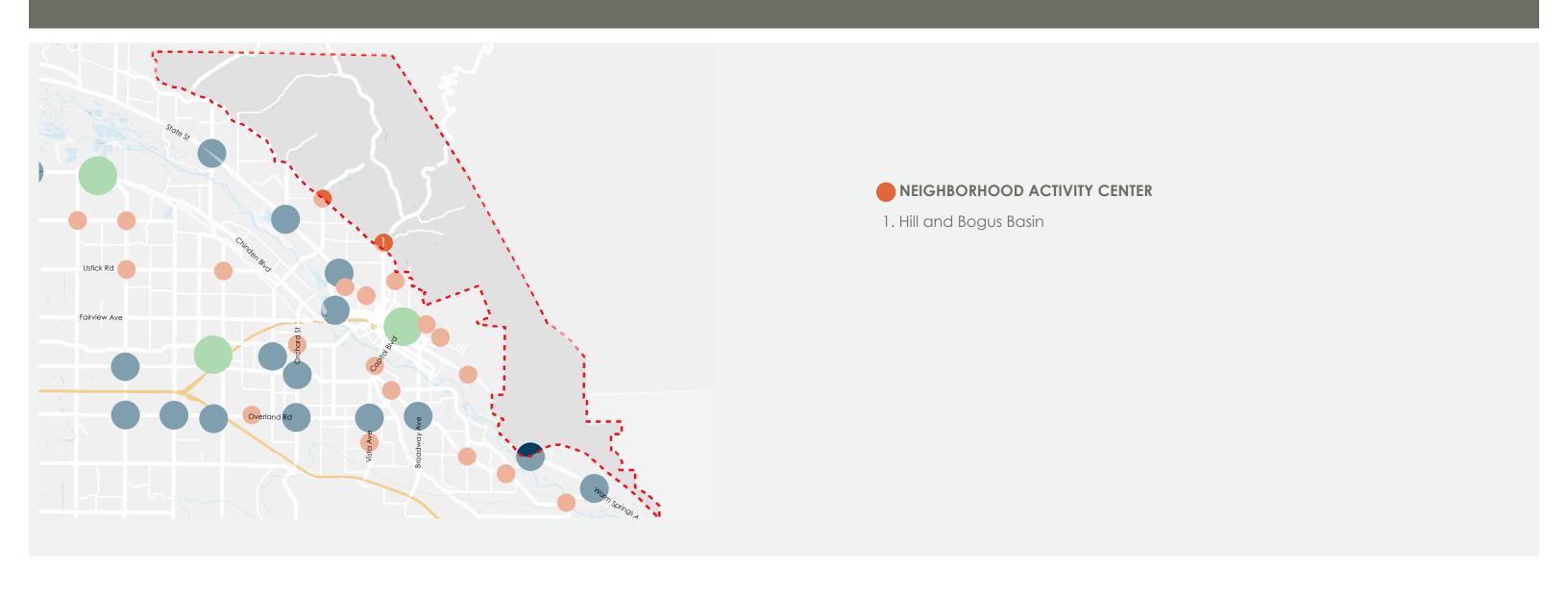
FOOTHILLS PLANNING AREA



42

Hill and Bogus Basin

NEIGHBORHOOD ACTIVITY CENTER

QUICK FACTS

PLANNING AREA	Foothills
PARCELS	260
ACRES	133
TAXABLE VALUE	\$121,949,200
TAXABLE VALUE PER ACRE	\$917,427
VACANT ACRES	15
% VACANT	11.60%



507

42.5

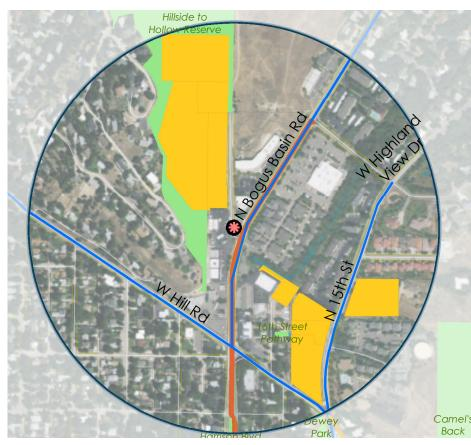
JOBS **474**

\$61,555



BUSINESSES 23

COMMUNITY DESTINATIONS



• 0.25 mile radius

See Map Legend on Page 11.

HOUSING UNITS 324

51.5% OWNER OCCUPIED

39.8% RENTER OCCUPIED

8.6% VACANT

AVERAGE HOUSEHOLD SIZE

1.71

HOUSING UNITS PER ACRE

\$359,259

TRANSPORTATION

COMMUTE TRIPS

	DRIVE ALONE	62.7%
	CARPOOL	16.6%
	PUBLIC TRANSIT	2.7%
*	WALK	1.4%
50	BICYCLE	5.1%
		1%
\uparrow	WORK FROM HOME	10.8%



AUTOS PER HOUSEHOLD

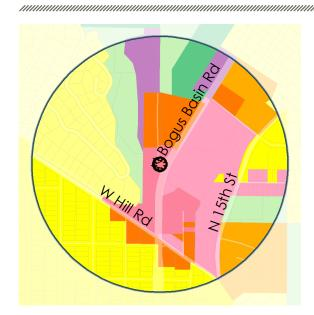


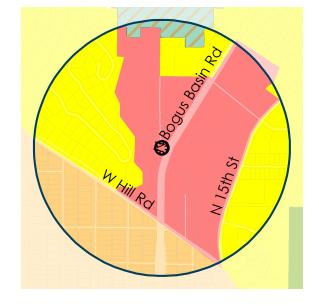
SERVED BY TRANSIT ROUTES
R14 Hyde Park



EXISTING BICYCLE INFRASTRUCTURE
Hill Road, Bogus Basin Road, & 15th
Street Bike Lanes

ZONING & LAND USE DESIGNATIONS





ZONING		
A-1	23.2%	
R-1B	17.0%	
C-1	14.6%	
R-1C	14.5%	
R-2	11.6%	
R-3	5.6%	
C-2	4.8%	
L-O	4.4%	

4.2%

LAND USE		
Mixed Use	41.6%	
Suburban	36.0%	
Compact	20.0%	
Slope Protection	2.4%	